HARVEY MALSIE

AUTUMN WINTER '22
















It is always good to meet a fellow hillwalker with whom you can trade stories, advice, jokes and tips. We first bumped into adventu e film-maker Keith Partridge at the Dundee Mountain Film Festival in 2019 and were struck by his infectious enthusiasm for the outdoors. Keith has travelled all over the world filming in the mountains and has an impressive roster of productions to his name, including the incredibly dramatic film about Joe Simpson's ill-fated climb in the Andes, *Touching the Void*. We were delighted when he agreed to film some p omotional videos for HARVEY Maps in the Trossachs. Maybe hiking to the summit of Ben A'an (454m) isn't quite as exotic as some of Keith's adventures but the Harvey team enjoyed being film stars for the da . We were amazed when Keith pulled a bewildering array of cameras, lenses, tripods, and then finally a d one out of his backpack! See the results of the video on the HARVEY Maps Youtube channel and find out mo e about Keith's exploits around the world on p10.

We also talk to Kevin Mitchell of Scottish Mountain Rescue. We all know what a valuable role the Mountain Rescue teams play, and are rightly impressed by the volunteers who choose to go out on the hill to help people in distress. In his article, Kevin takes us behind the scenes and highlights the crucial role the Incident Manager plays in a call out. This is the person who has the responsibility of co-ordinating the whole rescue operation, organising numerous teams and gathering information while keeping a cool head in a rapidly changing situation. Read more on p6.

Elsewhere in this issue we visit the Southern Highlands of Scotland, Hadrian's Wall and the Brecon Beacons National Park, the location of that incredible sunset on our cover photo. I for one particularly love walking in the cooler months when the low winter sun can provide a quality of light you never see at other times of the year. Enjoy your walking as the nights draw in!



Chris
editor
cartographer
HILLWALKER

Unless credited otherwise, images © stock.adobe.com Map extracts © HARVEY 2022 INSIDE Autumn/Winter '22

4 Maps & Places

Loch Lomond & The Trossachs

6 Scottish Mountain Rescue

How to coordinate a rescue mission

8 Maps & Places

Celebrating 1900 years of Hadrian's Wall

10 Adventure Camera Man

Q&A with Keith Partridge

14 Maps & Places

Brecon Beacons

16 Map Gifts

Our most popular gifts this season

18 Maps

Full range of maps





HARVEY + Top Out special edition beer



It's an ideal combination: mapmakers who drink beer meet brewers who love maps! There are few things more satisfying after a long day out on the hills than a glass of beer. So we were delighted when our friends at Top Out Brewery suggested collaborating with them to produce a limited edition beer.

The brewers at Top Out are all outdoor enthusiasts and each of their beers is inspired by a different hill or mountain. For our

inspiration we looked to our local hill. Ben Ledi, on the eastern edge of Loch Lomond and the Trossachs National Park and which overlooks Harvey HQ in Doune. It offers glorious views in all directions and is surrounded by shimmering lochs; our team is often found 'Up and Doune' this iconic mountain.

'Up and Doune' Cashmere Pale Ale is available from Top Out in cans and keg.

www.topoutbrewery.com



explore

The Trossachs

Loch Lomond and the Trossachs is one of only two National Parks in Scotland. It has a wide variety of landscapes to explore, on foot, by bike or on the water, and a HARVEY map is an essential part of your kit.



Loch Lomond & The Trossachs

If you are looking to climb Ben Lomond, the most southerly Munro, this is the map for you. Go up via the Ptarmigan ridge and lose the crowds, then descend via a good path on its broad southern slopes to the shores of Loch Lomond.



The Great Trossachs Path

At only 30 miles in length, the Great Trossachs Path packs a lot into a short distance. From Callander to Inversnaid on the Loch Lomond shore, the path can be enjoyed on foot or by bike, or along the water by ferry, kayak and even steamship!



Southern Highlands

A huge area is covered on this British Mountain Map, including 63 peaks over 2000 feet (610m), from Ben Cruachan and the Cobbler in the west to Ben Vorlich and Loch Earn in the east.



Rob Roy Way

The route covers 77 miles from Drymen to Pitlochry and follows tracks and paths used by Rob Roy MacGregor during the times of the Jacobite uprisings in the 17th and 18th Centuries.

For more titles, see page 18. 5

SCOTTISH MOUNTAIN RESCUE INCIDENT MANAGER OR JUGGLER?

OS TISH MOUNTAIN PESCUE R

Behind the scenes at Scottish Mountain Rescue

When someone is in trouble in the hills and remote areas of the UK, they call 999 and ask for Police, then Mountain Rescue. Kev Mitchell, Scottish Mountain Rescue Vice-Chair and Ochils team member, explains how a call out is coordinated by the team Incident Manager.

Incident Management is a highly skilled role that involves making a plan for many moving pieces. From the moment a call is received, the Incident Manager has to co-ordinate the rescue with a variety of partners, from Police Scotland to HM Coastguard, to make sure team members are kept safe and that the casualty is found and treated as quickly as possible.

So, what happens in the mind of an incident manager when the phone rings at 1.00am with a call out?

The first thing to consider is what information you have, and what is the level of urgency and risk to the casualties. An initial assessment of risk is critical and needs to be considered and decided in a matter of minutes.

Does the scenario dictate a full or a partial team call out, or does the team standby until further information is received? If the team is to be called out, an appropriate rendezvous point (RV) is agreed with Police Scotland, at which point the juggling begins, as team members, vehicles and kit all need to be at the RV on time

The 'golden' hour for an Incident Manager is the first hou . Once the upfront jugaling is finished the Incident Manager can start to think about what other scenarios might occur and plan for them. This could involve requesting social media information to assist the search process, or there could be Strava links or specialist apps that may also assist. We can call on additional mountain rescue teams, and this capacity to work together is one of the strengths of Scottish Mountain Rescue.



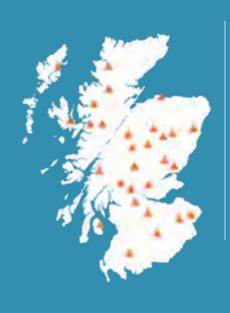
© Arran Mountain Rescue Team

We hope that by managing the incident well and with a huge amount of effort by our volunteers on the hill, we will find, t eat and evacuate the casualty. To do this the Incident Manager must assist the hill parties to get the resources to the casualty and to organise the logistics of the evacuation, liaising with Police Scotland and the Scottish Ambulance Service or HM Coastquard. It is always a good plan after a long rescue to think about the welfare of the team members and ensure hot drinks and food are available when they return.

It is tempting to stand folks down as soon as possible but a 'hot' debrief is a very good way to pick up the good, and not so good, aspects of a call out. Post rescue, consideration needs to be given to team members' wellbeing, especially after a long, traumatic call out, and follow up calls to team members over the next few days is to be encouraged.

Remember, if you need assistance from volunteer mountain rescue teams anywhere in the UK, dial 999 and ask for Police, then Mountain Rescue.

RESCUE BASES



Scottish Mountain Rescue represents 25 civilian Mountain Rescue Teams across Scotland. These teams are made up of highly trained volunteers who are available 24 hours a day, 365 days a year to respond to emergencies and to carry out a world-class, specialist search and rescue service in the mountains and remote areas of Scotland


Volunteering to save lives

Any hour, any day, any weather

www.scottishmountainrescue.org

explore more trails

Long distance routes are an excellent way of exploring a region and often other trails join or intersect at various points along the way. Hadrian's Wall country is no different.



Settle to Carlisle Way

For 154km, this route takes in each station of the famous Settle to Carlisle railway line. The route connects with Hadrian's Wall Path at Carlisle and heads south through the Yorkshire Dales.



St Oswald's Way

Starting in Heavenfield, on Hadrian's Wall, and ending to the north on Holy Island, the 156km Way links places associated with St Oswald, King of Northumbria in the early 7th Century.



Pennine Way

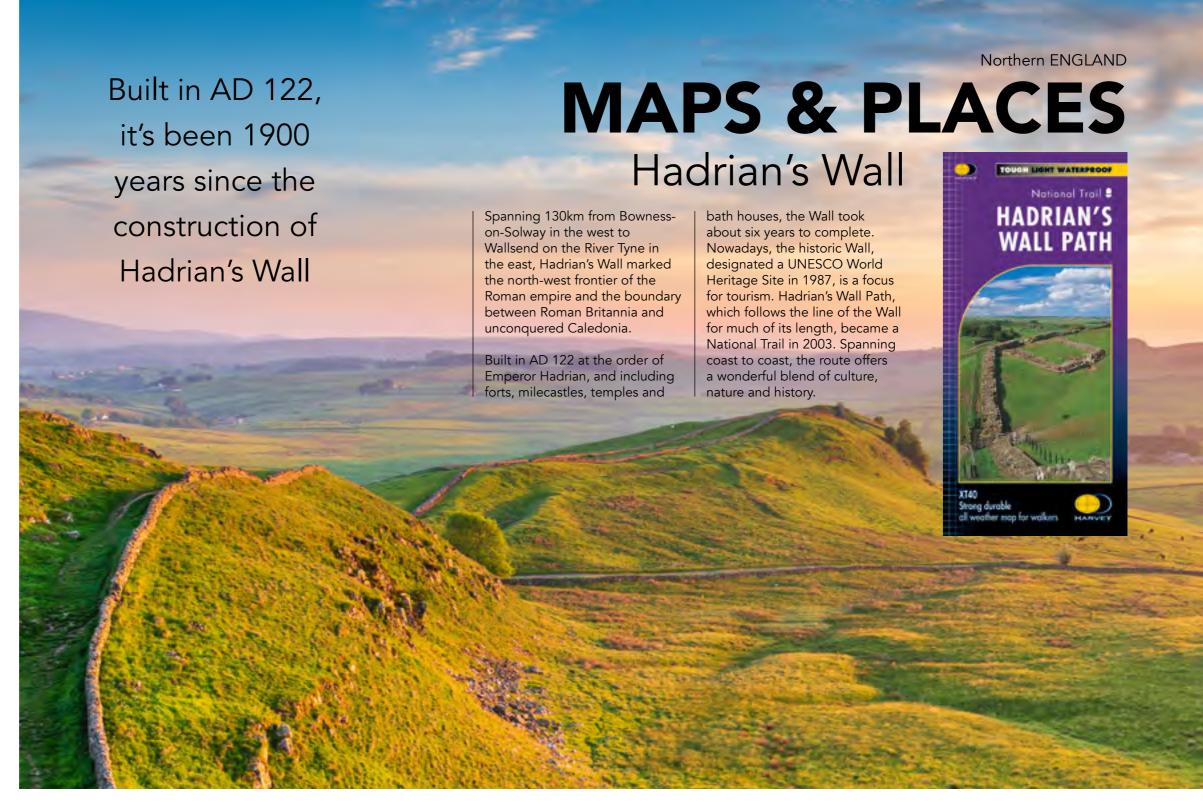
This iconic 431km trail starts in Edale in the Peak District and ends in Kirk Yetholm in the Scottish borders, sharing its route for approximately 14km with Hadrian's Wall Path. Two HARVEY Maps cover the entire route of the Pennine Way.



Cumbria Way

From Ulverston in the south to Carlisle in the north (where it connects with Hadrian's Wall), this 112km trail is a fantastic way to explore the beautiful and dramatic landscape of Cumbria.

For more titles, see page 18.





Not to miss...

The central section of the Path, which crosses the southern edge of Northumberland National Park, is where the Wall and other Roman remains are at their most visible.

Situated near Haydon Bridge and Hexham, Housesteads Roman Fort is one of best places to learn about the Roman Empire and the way of life in 2nd Century Britain. Housesteads, known originally as Vercovicium ('place of the effective fighters'), was one of 16 permanent bases along Hadrian's Wall and offers a unique insight into how barracks, hospitals, heating systems and even toilets were constructed in Roman

THE LIFE OF AN **ADVENTURE CAMERA MAN**

Keith Partridge produced the HARVEY Maps short film, The Adventure, which starred members of the team out and about in the Trossachs National Park, showcasing the range of HARVEY maps being used by runners, walkers and bikers.

On a much larger scale, Keith finds himself filmin on all continents. From the Eiger's North Face, a storm bound winter Arctic, and a toxic fume-filled Indonesian volcano, to hunting with eagles in Mongolia, and the white-water caves of Papua New Guinea, Keith has been pushing the limits of extreme filmmaking for television and cinema.

We were lucky enough to catch up with Keith in amongst his travels between the USA, Alaska and Columbia. Read the full article on the HARVEY blog to find out mo e about Keith's experiences.



Keith Partridge abseiling Angel Falls

So, how did it all start? Was it your childhood dream to become an adventure camera

Well I'm not sure anyone really knows what they want to do in their future lives. I certainly didn't. But adventures exist all around us no matter where and as a young lad I would love to jump on my bike and explore the quiet countryside of North Norfolk but I never dreamt that those times would lead to a life of filming adventu es.

I was going to head to university to study geology after finishing school but things didn't work out. At the age of 18 I felt things crumble.

One Friday, there was a job advert in a local paper for Trainee Technicians at the BBC. The reason my studies had been such a failure is that I was spending all my time D-Jing, running a disco business, where I and my friend Simon had designed and built much of the gear, with help from our dads. Studying was far less fun. My other passion was in stills

photography. On looking at the application form, with my extracurricular activities I ticked all the BBC boxes and landed the job.

How do you and your team work together to navigate and stay on track?

In many of the film locations in which we find ourselves, the complexity of the terrain seems to outstrip the level to which the ground has been surveyed which renders many of the available maps not particularly useful. So we definitely stick togethe, which is sometimes easier said than done especially in dense rainforest. Stop to retie a lace and you disappear in an instant.

Have you ever got lost on any expeditions in the UK, or had to heavily rely on a map and compass?

A long time ago I was on a solo trip trying to bag all the Munros around Loch Mullardoch and Glen Affric. It was February and I intended to bivouac on the ridges whatever the weather. I'd planned the route meticulously

to take in all the subsidiary summits with a route card now sealed with my map in its case.

My first night out was a delight, laying beside the summit of Carn nan Gobhar with starlight and a purring stove. The following morning when I wriggled upright in my bivi-bag I found the cloudbase had dropped considerably and the wind was increasing. I was totally reliant on the map, compass and timings.

Who or what is your main inspiration, and what keeps you coming back to take on new filming projects?

This boils down to two major things; being a part of a closeknit group of people all pulling in the same direction, and the fact that we live within an infinitely varied, wildly fascinating and spectacular planet. Each film project brings a set of unique and dynamic challenges, where creativity swirls with the physical, technical, environmental and personal aspects of adventure. Plus it's about as much fun as being a kid in a sweet-shop and toy-shop combined. It's a privilege to spend time with experts in the field, whether they are indigenous people, scientists or adventurers.

To read the full Q&A with Keith Partridge, visit our blog online by scanning the QR code below.



LIVING ON THE EDGE

From the outside looking in, your work involves a lot of living life on the edge, sometimes literally. Do you find the work that you do is risky or dangerous?

I'm not going to lie, there is often risk on these filming adventures, but it is part and parcel of the game. Natural environments are infinitely more powerful than we will ever be and so it is best to respect where we are and just who we are.

All of us have our physical, mental and emotional limits, and, while it's good to stretch them and reset where those limits are perceived to be, it's also easy to push into that zone of misadventure. Negativity, and even trauma, can overtake those positive aspects of treading the razor's edge of true adventure.



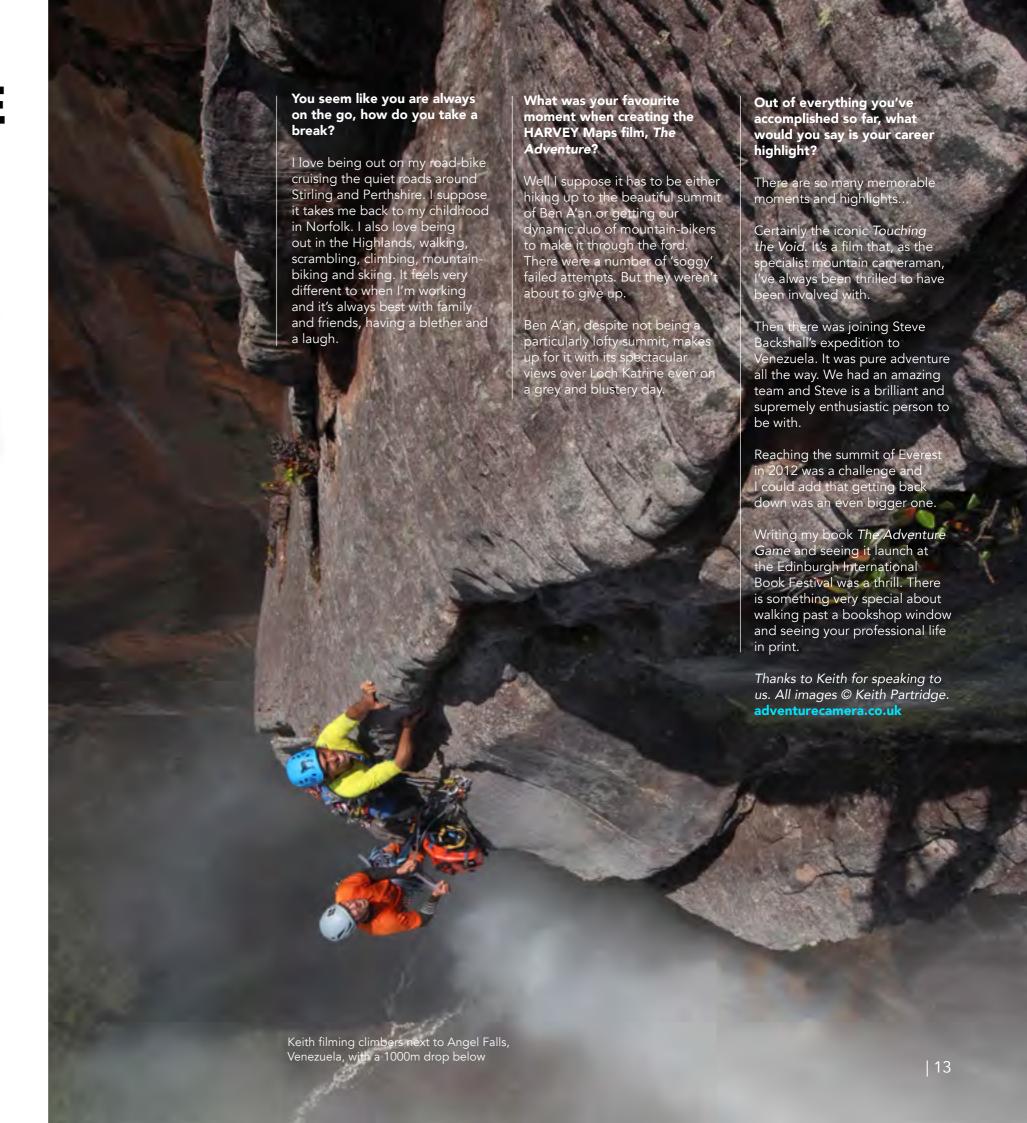


Having said that, we try to minimise risks through having a solid team, through detailed planning, having the right equipment and through everyone having the ability to air their thoughts and concerns.

Squirming through a lengthy 'squeeze' on an ice-caving trip with tottering boulders of an active volcanic crater beneath the chest and 180 feet of glacial ice above the helmet is not everyone's cup of tea. It is best to say so before committing and, once underway, stay calm, even if there has to be a little inner talking-to.

Experience counts for a lot but we can never be in total control.

Keith skiing in Glen Coe, and trekking on an ice cap in Iceland



12 |



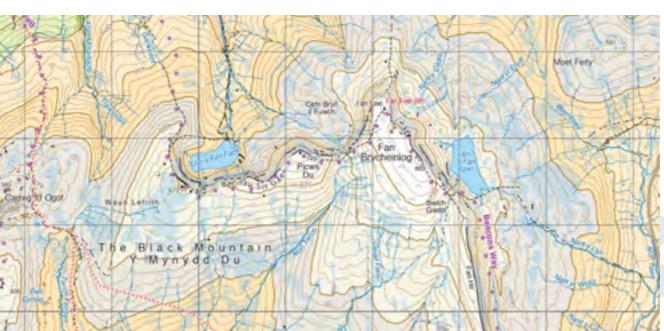
Waterfall Country

Tucked away on the southwest edge of the National Park you will find stunning and dramatic waterfalls. Steep wooded gorges, carved by the rivers Mellte, Nedd-fechan and Hepste, house more than a dozen waterfalls and numerous caves.

There are several well marked trails to help you find each of the

falls, the Four Falls Trail being the most well-known, which takes in the popular Sgwd yr Eira, known as the 'waterfall of snow'.

Also in the area, close to the village of Coelbren, lies Henrhyd Falls, the tallest waterfall in south Wales and once used as the entrance to the Batcave in the 2012 film, *Batman: The Dark Knight Rises*.



explore National Parks

With fantastic coverage, easy depiction of hills and valleys and clear, detailed mapping, the lightweight and waterproof British Mountain Map is the perfect companion.



Snowdonia South

To the north, and covered by two maps, lies Snowdonia, Wales' largest National Park. Whilst Snowdon often grabs the headlines, the southern mountains of the Arans, Arenig Fawr and Cadair Idris are no less eye catching.



Lake District

Home to England's highest peak, Scafell Pike, and full of picturesque lakes and mountains, the Lake District is the most visited of all the National Parks in Great Britain. Now a World Heritage Site, the region offers everything for the outdoor enthusiast.



Dartmoor

Known for its wild ponies, ancient standing stones and craggy tors, Dartmoor National Park is wild moorland at its very best. A fantastic landscape for cycling, kayaking, walking, bouldering and more, the whole of the Park is covered on this one map.



Cairngorm

The largest of all the National Park's in Great Britain, the Cairngorms include many of the UK's highest mountains as well as beautiful moorlands, rivers and forests. In winter, the landscape is transformed into the perfect playground for snow sports.

For more titles, see page 18.

MAP GIFTS

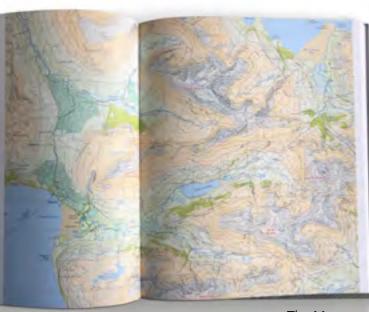
Are you looking for something different for a map-loving friend? Or perhaps you fancy treating yourself to some unique map-themed gear to match the map in your hand when out on the hill! Whatever you need, we are sure to have something to tickle your fancy.

For map-based games, head to the HARVEY website and explore the full range of the MAZZLE – the ultimate jigsaw for map lovers. You will also find Map Playing Cards, perfect for the rucksack and your next adventure.

If you are looking to stand out from the crowd, then take a look at the wide range of map inspired apparel and gear, including X-Tee shirts, XT Headwear, Contour 15 Hiking Socks, Waterbottles and Map – Measure – Go! scale bar

For complete map indulgence, look no further than The Munros, The Complete Collection of Maps, a beautiful hardback collection of detailed mapping for all 282 Munros of Scotland.

www.harveymaps.co.uk/acatalog/giftshop



The Munros, The Complete Collection of Maps

46 A beautiful book depicting some of the most beautiful places on earth, HARVEY has created a cartographic masterpiece.


Nigel Williams

FREE UK **DELIVERY**

XT HEADWEAR £15.00



THE MUNROS £35.00





CONTOUR NOTEBOOKS

AVAILABLE IN A5 & A6 SIZE FROM £8.00

MAP - MEASURE - GO! LACES

TOUGH LIGHT FROM

WATERBOTTLE, £13.50

THERMABOTTLE

& ENAMEL MUG



ONE PAIR FOR £7.50 OR 2 PAIRS FOR £12.50

THE CONTOUR COLLECTION





PERSONALISED CONTOUR PRINTS SEE THE FULL RANGE ONLINE FROM £20.00

X-TEE SHIRTS

SEE THE FULL RANGE ONLINE FROM £22.50



THE MAZZLE A MAP JIGSAW PUZZLE



SEE THE FULL RANGE ONLINE £24.95

PLAYING CARDS



UNIQUE SECTION OF MAP ON EACH CARD SEE THE FULL RANGE ONLINE

SUPERWALKER

Scotland

An Teallach & Fisherfiel Arran including Arran Coastal Way Arrochar Alps Ben Alder

Ben Lawers & Schiehallion Ben Ledi & Callander

Ben Nevis, Mamores & Grey Corries Ben Venue

Cairn Gorm & Ben Avon Crieff & Comrie, Doune, Dunblane Fannichs, Seana Bhraigh & Ben Wyvis

Galloway Hills Glen Coe, Glen Etive & Black Mount

Knoydart, Kintail & Glen Shiel Loch Lomond & The Trossachs Lochnagar & Glen Shee Mull, Iona & Ulva Ochil Hills

Pentland Hills Pitlochry, Loch Tummel & Blair Atholl Rum, Eigg, Canna, Muck Skye The Cuillin

Skye Trotternish Suilven, Stac Pollaidh & Ben More Assynt

Trossachs North, Loch Lyon and Crianlarich

Cheviot Hills Dartmoor North Dartmoor South Forest of Bowland

Lake District East, Helvellyn, Ullswater & Grasmere

Lake District North Lake District South East Lake District West

Malvern Hills (1:12,500) Peak District Central Peak District North

Peak District South Yorkshire Dales Bentham Yorkshire Dales North East Yorkshire Dales North West Yorkshire Dales South East

Yorkshire Dales South West

Republic Of Ireland Connemara (1:30,000)

Macgillycuddy's Reeks (1:30,000) Wicklow Mountains (1:30 000)

Northern Ireland Mourne Mountains

Isle of Man Isle of Man (1:30,000)

Brecon Beacons East Brecon Beacons West Snowdonia Aran Snowdonia Cadair Idris Snowdonia North Snowdonia Central (coming soon)

Snowdonia South (coming soon)

TRAIL MAP

1:40,000 - the entire route on one sheet

Affric Kintail Way Arran Coastal Way Cape Wrath Trail North Cape Wrath Trail South East Highland Way Great Glen Wav John O'Groats Trail Rob Roy Way Skye Trail South Loch Ness Trail Southern Upland Way Speyside Way St Cuthbert's Way The Great Trossachs Path West Highland Way

England

Cleveland Way Coast To Coast Cotswold Way Cumbria Way Dales Way Hadrian's Wall Path Nidderdale Way North Downs Wav Northumberland Coast Path Peddars Way & Norfolk Coast Path Pennine Bridleway Pennine Way North

Pennine Way South Ridgeway Settle To Carlisle Way Shropshire Way South Downs Way South West Coast Path 1 South West Coast Path 2 South West Coast Path 3

St Oswald's Way Thames Path Two Moors Way Yorkshire Wolds Way

Anglesey Coastal Path Glyndŵr's Way Offa's Dyke Path Wales Coast Path 2 Wales Coast Path 3 (including Pembrokeshire Coast Path)

EULTRAMAP

1:40,000 - detailed and pocket-sized

Scotland Arran including Arran Coastal Way Arrochar Alps Ben Alder

Ben Lawers & Schiehallion Ben Nevis, Mamores & Grey Corries Cairn Gorm & Ben Avon Glen Affric

Glen Coe, Glen Etive & Black Mount Loch Earn, Glen Ogle & Killin Loch Lomond & The Trossachs

Loch Monar Ochil Hills Pentland Hills Suilven, Stac Pollaidh & Lochinver

Trossachs North, Loch Lyon & Crianlarich

England

Dartmoor North Dartmoor South Lake District Fast Lake District North Lake District South East Lake District West North York Moors East North York Moors West Peak District Central Peak District North Peak District South Yorkshire Dales North East Yorkshire Dales North West Yorkshire Dales South East

Brecon Beacons East Brecon Beacons West Snowdonia Central Snowdonia North

BRITISH MOUNTAIN MAP

1:40,000 - detailed mapping of a large area, made in conjunction with the BMC and Mountaineering Scotland

Scotland

Assynt & Coigach Ben Nevis & Glen Coe Cairngorms & Lochnagar Knoydart, Kintail & Glen Affric Schiehallion, Ben Lawers & Glen Lyon Southern Highlands Torridon & Fisherfiel

Dartmoor

Lake District

North York Moors

Yorkshire Dales

Brecon Beacons Snowdonia North Snowdonia South

MUNROS

8 **Book** ហ៊ុំ The Munros, The Complete Collection of Maps

§ CYCLING MAPS

£5.00 · **Cycle Touring** Clackmannanshire Fast Perthshire

Highland Perthshire Stirling, Forth Valley & The Trossachs

Yorkshire Dales for Cyclists Cycle Rides in the Yorkshire Dales Off-Road, MTB and Long Distance Coast To Coast West for MTB Coast To Coast East for MTB

Dales North Yorkshire Dales Cycleway

British Cycling Map

Dartmoor For Cyclists Forest Of Bowland

CHALLENGE

HARVEY also publishes Fell Race maps for many of the popular UK races.

Charlie Ramsay Round

Paddy Buckley Round

EnglandBob Graham Round Frog Graham Round Gerry Charnley Round

SUMMIT

1:12,500 maps to help with navigation

Scafell

Aonach Mór Beinn Alligin Ben Nevis Buachaille Etive Mòr

Scotland

Creag Meagaidh

SOUTDOOR ATLAS

1:40,000 - detailed mapping of National Parks in a handy book

Scotland

Loch Lomond & The Trossachs

England Lake District

B DAY WALKS

Scotland

West Lothian Atlas

England - other maps Cannock Chase Settle-Carlisle Railway Wells of Malvern

England - Yorkshire Dales

Askrigg to Aysgarth walks Grassington Walks Hawes Walks Pateley Bridge Walks Reeth Walks Sedbergh Walks Settle Walks Skipton & Surrounding Walks

Upper Swaledale Walks Yorkshire Dales For Touring & Planning

MAP GAMES

Map Playing Cards
Lake District Scafell to Windermere Glen Coe Hadrian's Wall Path Peak District Gritstone Edges Pennine Way North Pennine Way South Skye The Cuillin Snowdon West Highland Way

MAZZLE - Map Jigsaw Puzzle Ben Nevis & Glen Coe

Cairn Gorm Central Lake Distric Isle of Arran Loch Lomond & The Trossachs Mourne Mountains Peak District Skye Cuillin Snowdon The Munros

Yorkshire Dales

We also stock a range of teaching resources and navigation aids. Please visit our website for full details.

harveymaps.co.uk

MAP "A place to discover how we make maps

Come and see how we make our award winning maps in the Map Bothy. Speak with our knowledgeable and friendly team and browse our range of maps and map gifts in the Map Shop.

Located in **Doune**, Scotland, close to Callander, Dunblane and the city of Stirling.

Just 5 minutes drive from the M9, A9 and A84.

Current opening hours available online.

harveymaps.co.uk

12-22 Main Street, Doune, FK16 6BJ, Scotland T: +44(0) 1786 841202 E: sales@harveymaps.co.uk