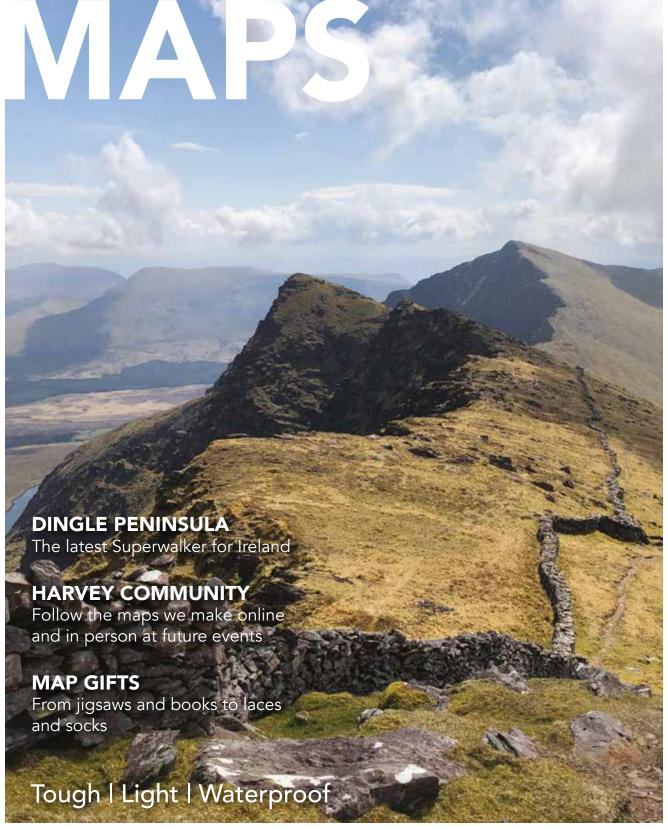
HARVEY

AUTUMN WINTER '23















Few people in the HARVEY Maps production team would deny that the survey stage of map production is a big perk of the job. "You mean you get paid to walk the hills?!" is a phrase I have heard more than once when I have fallen into conversation with a fellow walker on a mountainside. Of course there is more to the survey than simply going for a walk and not getting lost. We check that the map is an accurate representation of the features on the ground and that any new features are recorded - new fencelines, paths, and areas of woodland change surprisingly frequently! This summer we have been lucky and the survey team have been sent out twice to check new areas of HARVEY mapping. In the spring the team headed out to the far west of Ireland to survey the Dingle Peninsula in County Kerry (see p4). Later in the summer we visited the north west of Scotland to walk the remote hills of Foinaven, Ben Hope, Ben Loyal and Ben Klibreck. Read more about HARVEY mapping in this astonishing wilderness on p8.

Also in this issue, TV presenter and archaeologist Mary-Ann Ochota tells us about the Ridgeway. This ancient route in southern England offers a fascinating walk through rolling chalk downland and is celebrating its 50th Anniversary as a National Trail.

If you would like to keep up to date with all the news at HARVEY Maps, one way to do so is to bump into us when we are out mapping the hills. Perhaps a more reliable way is to follow us on social media, sign up to our fortnightly newsletter, or come and see us at some of the many outdoor shows we shall be attending over the coming months - read more on p10. And if you are passing through central Scotland on your way to a walk, do pop into HARVEY HQ in Doune and say hello!



Chris
editor
cartographer
HILLWALKER

Unless credited otherwise, images © stock.adobe.com Map extracts © HARVEY 2023 Front cover photo © Cameron Bowskill

INSIDE

Autumn/Winter '23

4 Maps & Places

Dingle Peninsula

6 Ireland

Explore Ireland

8 Maps & Places

Foinaven & Ben Hope

10 @harveymaps Community

Find us on social media and at events

14 Maps & Places

Ridgeway National Trail

16 Gift Guide


Explore the HARVEY Maps gift range

18 Maps

Full range of maps



The North Pole





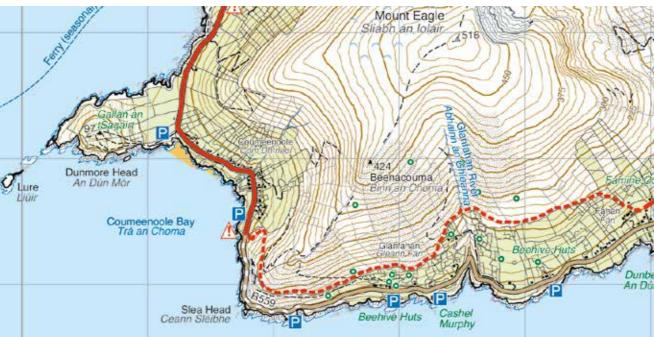
Dingle Way

The Dingle Way loops around the peninsula, approximately 160km in length and forming a circuit which traditionally begins and ends in Tralee.

For most people, the most dramatic part of the trail lies at the far west of the peninsula. Leaving Dingle town, the walker rounds Slea Head and looks out to the Blasket Islands, currently uninhabited after the last

residents abandoned the islands in the 1950s, and notable for a number of Irish language writers who vividly described their way of life. The Blasket Centre at Dunquin offers an insight into the lives of the last Islanders.

More recently, the peninsula has provided locations for Hollywood films such as Ryan's Daughter and Star Wars: The Last Jedi.




explore **Ireland**

HARVEY Maps have coverage of other interesting corners of the Emerald Isle.

CONNEMARA SUPERWALKER XT30

Connemara

Connemara lies on the western coast of County Galway and has a strong association with traditional Irish culture. Compact mountain ranges rise from a boggy landscape dotted with lakes. The region is famous for its wild terrain, soft light and warm welcome.




MacGillycuddy's Reeks

'The Reeks' are home to the only Irish peaks over 1000m. A strenuous but rewarding walk across the whole range will take 10-12 hours and reveal stunning views from Carrauntoohil, the highest mountain in Ireland.



Wicklow Mountains

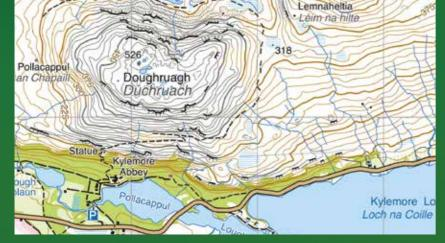
Forming the largest continuous upland area in Ireland, the Wicklow Mountains occupy the whole of the centre of County Wicklow and are easily accessible from Dublin. The Wicklow Mountains National Park offers many walks for all levels of f tness.



Mourne Mountains

The grandest range of hills in Northern Ireland offer a vast network of paths and trails, including a challenging walk which follows the iconic Mourne Wall. The dry stone wall was built to keep livestock from the rivers and reservoirs, and passes 15 summits on a rough circuit of the mountainous area.

Turn over for more inspiring ideas for walking in Ireland.



Extract from Connemara - Superwalker, 1:30,000, £14.50

Connemara

A magnificent region of rugged mountains, deep bogs and wild seas, Connemara is for many the spiritual heart of Ireland and remains a bastion of traditional culture and heritage. The mountains, valleys and off-shore islands are draped with the debris of seven thousand years of human settlement. Megalithic tombs, standing stones and ruined Famine Houses bear silent testimony to a once densely populated landscape.

Dominating the region are two compact mountain ranges, the Twelve Bens (na Beanna Beola) and the Maumturk Mountains (Sleibhte Mham Toirc) described by some writers as the Alps

in miniature. Together they encompass some 30 peaks, the highest being Binn Bhán (729m). They offer a huge variety of walking options from abandoned Famine Roads and Smuggler Ways along Killary Fjord (the only fjord in Ireland!), to classic high level ridge walking in the central Maumturks. The Western Way. a long-distance walking route, winds its way through these mountains from the shores of Lough Corrib in the south-east to the Atlantic waters of Killary Harbour in the north. water.

perhaps Ireland's finest mountain

EXPLORE IRELAND

HARVEY Maps have a growing number of map titles in

Mourne Mountains N. Ireland

BELFAST

DUBLIN_

_Galway

■Killarney

Ireland

t of the range hard, which at 850m ea level is also the

Ireland. The ascent is a stunning walk: a mix of woodland, rfalls, and the beautiful stone walls that run the length of the mountain. Views from the summit on a clear day can stretch as far as the Wicklow Mountains, the Isle of Man and the peaks of Wales, Scotland, and Donegal.

Wicklow Mountains

The Wicklow Mountains are justifiably popular with Dubliners and visitors from the rest of Ireland and overseas alike. One must-see attraction in the area is Glendalough, 'the valley of the two lakes'. The site is deeply connected to St Kevin, who established a monastery here in the 6th Century on the site of an even more ancient Bronze Age tomb. Set in a steepsided valley with two lakes, the remains of the 'Monastic City'

include stone churches and forts. many decorated crosses, and an imposing 30m round tower, one of the most recognisable landmarks in the area.

Powerscourt Waterfall, the highest waterfall in Ireland, is located just outside Wicklow Mountains National Park. It is set within the Powerscourt Estate, which includes an imposing mansion, acres of gardens, and even a whiskey distillery!

For all Superwalker titles, check out the Interactive Map Search

MacGillycuddy's Reeks

Home to many of the highest mountains in Ireland, County Kerry's MacGillycuddy's Reeks is perhaps the most famous walking area in Ireland and a must-visit for hiking enthusiasts. At the heart of the range is Carrauntoohil, Ireland's highest peak and an obvious challenge that keen walkers will want to attempt. There are various routes up the mountain, including the Caher Loop, the Devil's Ladder Route, and Brother O'Shea's Gully Route (arguably the most beautiful route and a steep scramble in places). It can also be tackled as part of a dramatic traverse of the entire range,

Dingle Peninsula

See pages 4-5. -

For those seeking less strenuous days out, a loop taking in Muckross Lake and Torc Waterfall offers an ideal way to discover the Killarney Lakes. The ascent of nearby Torc Mountain is relatively easy and has incredibly rewarding views from the top. Also close to Killarney is the Gap of Dunloe, one of the most famous attractions in Ireland. It was formed during the last Ice Age, when a glacier carved out the now famous U-shaped valley, leaving it littered with beautiful lakes and waterfalls.

into **the wilderness**

If getting off the beaten path and away from the crowds is your thing, then you can ill afford to miss a visit to these wild and remote locations.



Cape Wrath Trail


This is the ultimate in long distance walking routes. At roughly 320km (it is unofficial and there's often a choice of routes), this trail makes its way from Fort William to Cape Wrath, the north west corner of Scotland.

It passes through some of Scotland's wildest and most spectacular scenery; a good map is a necessity!



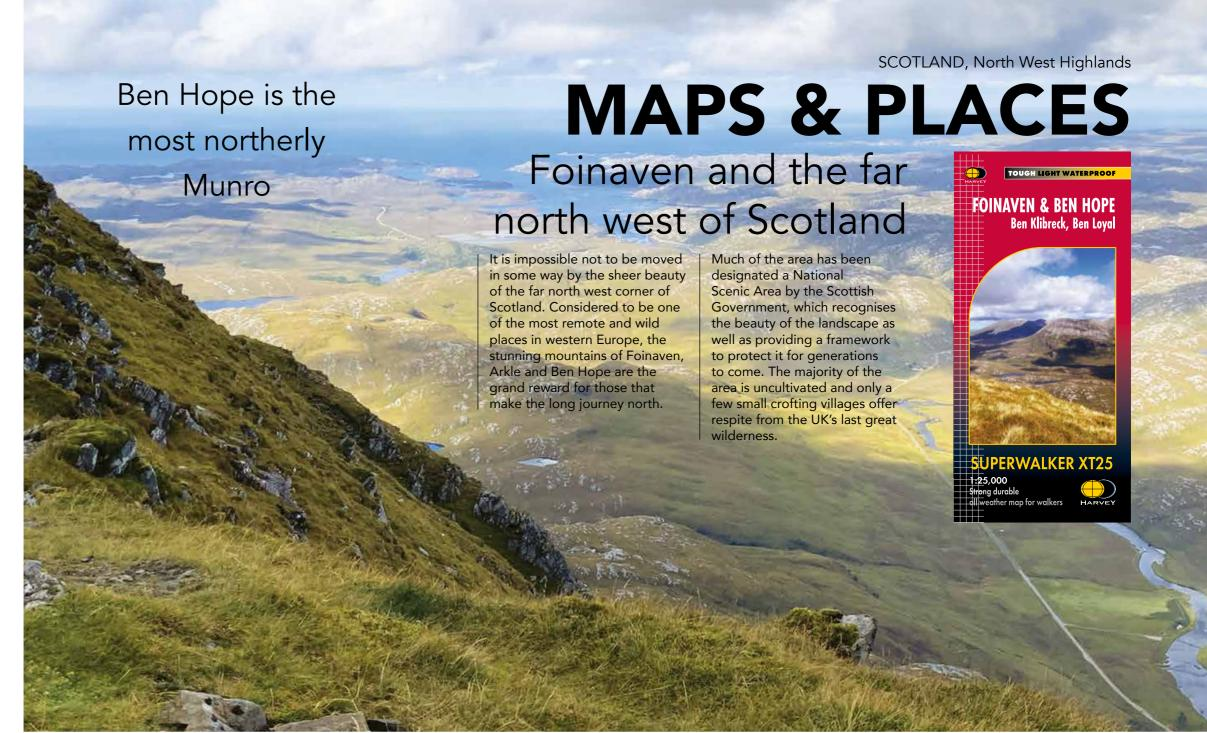
Assynt & Coigach

Home to some of the most beautiful and fascinating mountains in the UK, such as Suilven and Quinag, the area known as Assynt lies to the north of Ullapool in the far north of Scotland. Renowned for its impressive geology, this wild and exposed landscape offers beauty at every turn.



Fannichs

Heading south from Ullapool, and situated to the east of Torridon, lies the remote Fannichs mountain range that includes the renowned Seana Bhraigh. Home to 9 Munros, with limited easy access points from nearby roads, the Fannichs offers superb opportunities to get off the beaten track and into the wild.







Ben Hope

If you have made the effort to get all the way to Sutherland and the far north, then it would be foolish to not visit the mountain, Ben Hope, and bag the most northerly of Scotland's Munros.

At just 927m it is certainly not the highest mountain Scotland has to offer, but its remote and isolated position affords fantastic views over the wild and barren landscape all around.

The mountain lies in an area known as Flow Country, a very large area of peatland that provides one of the largest boglands in Europe. Don't forget to waterproof your boots!



@HARVEYMAPS COMMUNITY

Join our online community by following us on social media and sign up to our fortnightly newsletter! If you want to meet the team in person, you can find us at events, or stop by the Map Shop in Doune, Scotland!

Check out our social media channels where we post content from recent hikes with Cartographer Cameron, navigation tips, trail inspiration and new map releases! Get involved with our quizzes and polls on our stories, and see behind the scenes with the team on survey as they field check for upcoming map titles.

Like, save and comment on our posts to join in on the map chat!

Use the hashtags #Madeforadventure #HARVEYMaps, and tag us @harveymaps so we can reshare your posts!

@harveymaps 🧿 😝 🍏 👌

















NEWSLETTER

Sign up to our fortnightly newsletter to receive:

- Exclusive special offers
- The latest HARVEY news
- Info on the latest map releases
- Discounted Map of The Month
- Blogs from our navigation expert & more

We won't spam your inbox. We just send a friendly, fortnightly update written by the team, featuring the top 3 things going on at HARVEY Maps right now!



Scan to sign up!

EVENTS 2023 - 24

Come and see the HARVEY Maps team at one of our upcoming events! Find the HARVEY stall with exclusive discounts, fun giveaways, games and chat all things maps with the team. In 2024, HARVEY Maps will be at The National Running Show and The National Outdoor Expo, two of the biggest meet-ups within the outdoor community.

NOV 23rd - 25th

DUNDEE MOUNTAIN FILM FESTIVALBONAR HALL, DUNDEE

Be nspred by remarkable stories, films and guest appearances. Including an exhibition featuring art, photography and stands with outdoor gear and voluntary organisations.

http://dmff.co.u


JAN 20th - 21st

THE NATIONAL RUNNING SHOW NEC BIRMINGHAM

The ultimate experience for runners of all terrain. Listen to inspirational speakers and check out the latest kit and nutrition products. Perfect timing for runners who are training for events in the spring.

https://nationalrunningshow.com





MAR 23rd - 24th

THE NATIONAL OUTDOOR EXPONEC BIRMINGHAM

The biggest community meet-up for outdoor enthusiasts! Be inspired and motivated by guest speakers, and take part in a range of workshops and activities.

https://nationaloutdoorexpo.com

JUN 18th - 20th

OUTDOOR TRADE SHOW EXHIBITION CENTRE, LIVERPOOL

The UK's only large scale outdoor, sport and leisure trade show. A great opportunity for retailers to check out what's new in the outdoor industry.

https://outdoortradeshow.com

Check the individual event websites for the most up to date information.

Southern ENGLAND TOUGH LIGHT WATERPROOF National Trail **RIDGEWAY**

MAPS & PLACES

Ridgeway

Nicknamed 'The Oldest Road in Britain', sections of this National Trail are at least 5,000 years old. The Ridgeway links unique archaeological sites across southern England and connects a number of rare chalk grassland habitats, with distinctive bird, butterfly and plant populations. The route runs for 140km (87 miles) from Hackpen Hill at Avebury in Wiltshire, to Ivinghoe Beacon in Buckinghamshire. It passes through two Areas of Outstanding Natural Beauty, the North Wessex Downs and the Chiltern Hills, following the high ground of an undulating chalk ridgeline.

This year, The Ridgeway celebrates its 50th Anniversary, having been designated as a National Trail in 1973, 'The Ridgeway often feels surprisingly remote,' says TV presenter, archaeologist and Anniversary Patron Mary-Ann Ochota. 'It's a place to walk freely, take in huge views and dive into ancient history and rare wildlife. It's also a perfect choice for people wanting to complete their first National Trail, as the route-finding and terrain are straightforward.'

2023 marks the 50th anniversary of the Ridgeway as a **National Trail**



explore
National Trails

all of the way.

COTSWOLD

The south of England is home to some

of the most interesting National Trails,

Cotswold Way

and HARVEY Maps has you covered

When you think of England and its rolling hills, the Cotswolds are often cited as the key example. Starting in Chipping Camden, the 164km long Cotswold Way takes in beautiful woodlands, rolling pastures and chocolate box country vllages, before finishing in the vibrant and historic town of Bath.

Thames Path

Also with a foot in the Cotswolds, the Thames Path National Trail runs eastward from its source near Kemble, Cirencester for 298km until it reaches the Thames Barrier near Woolwich. It passes through beautiful <u>rural</u> and urban landscapes, culminating in a fascinating walk through the centre of London.

NORTH DOWNS

North Downs Way

As it passes through the picturesque Surrey Hills and the Kent Downs, the 246km North Downs Way is a fantastic retreat from the bustle of city life. With historic sites all along the route, there is much to admire as you make your way from Farnham in the west to the White Cliffs of Dover in the east.

SOUTH DOWNS

South Downs Way

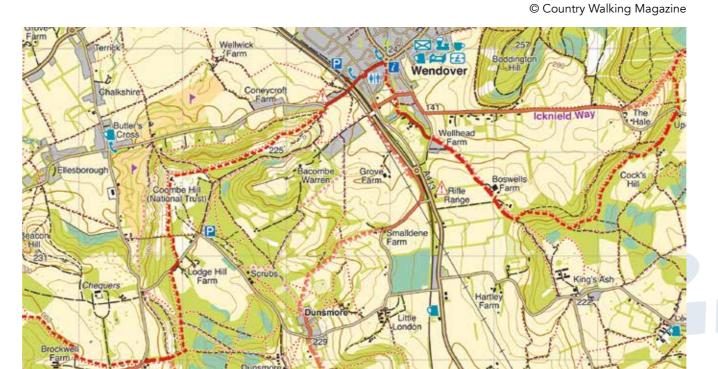
The much loved South Downs National Park is home to the National Trail of the same name. Starting in Winchester, and finishing on the south coast at Eastbourne, the gentle 160km Way passes along beautiful chalk escarpments, following old drove roads, and is perfect for walkers, cyclists and also horse riders.

For more titles, see page 18.

Not to miss...

Avebury is the largest henge in Europe, a circular earthwork constructed in the Neolithic (late Stone Age), around the same time as Stonehenge. Unlike its more famous cousin, there are no tickets and few barriers at Avebury, so you can wander freely around the massive stones and earthworks.

Follow the course of a Saxon warpath to join the Ridgeway and begin your journey east. Other archaeological highlights en route include the Uffington White Horse hillfigure, Wayland's Smithy chambered tomb and a series of impressive Iron Age hillforts. You'll also travel through villages with cottages built from chalk blocks, under the brick bridge at Goring on Thames designed by Brunel, and past Chequers, the Prime Ridgeway is varied – you'll walk Downs, and deep holloways through the Chilterns.



Minister's country residence. The wide droveways over the Wessex

MAP GIFTS

Are you looking for something different for a map-loving friend? Or perhaps you fancy treating yourself to some unique map-themed gear to match the map in your hand when out on the hill! Whatever you need, we are sure to have something to tickle your fancy.

For map-based games, head to the HARVEY website and explore the full range of the MAZZLE – the ultimate jigsaw for map lovers. You will also find Map Playing Cards, perfect for the rucksack and your next adventure.

If you are looking to stand out from the crowd, then take a look at the wide range of map inspired apparel and gear, including X-Tee Shirts, XT Headwear, Contour 15 Hiking Socks, Waterbottles and Map–Measure–Go! scale bar laces!

For complete map indulgence, look no further than *The Munros, The Complete Collection of Maps*, a beautiful hardback collection of detailed mapping for all 282 Munros of Scotland.

www.harveymaps.co.uk/acatalog/giftshop



The Munros, The Complete Collection of Maps RRP £35.00

A beautiful book depicting some of the most beautiful places on earth, HARVEY has created a cartographic masterpiece.

Nigel Williams

FREE UK

DELIVERY



SUPERWALKER

An Teallach & Fisherfield Arran including Arran Coastal Way Arrochar Alps Ben Alder

Ben Lawers & Schiehallion Ben Ledi & Callander Ben Nevis, Mamores & Grey Corries

Ben Venue Cairn Gorm & Ben Avon Crieff & Comrie, Doune, Dunblane Fannichs, Seana Bhraigh & Ben Wyvis

Foinaven & Ben Hope Galloway Hills

Glen Coe, Glen Etive & Black Mount

Knoydart, Kintail & Glen Shiel Lochnagar, Glen Shee & Mount Keen Mull, Iona & Ulva

Ochil Hills Pentland Hills

Pitlochry, Loch Tummel & Blair Atholl Rum, Eigg, Canna, Muck Skye The Cuillin

Skye Trotternish

Suilven, Stac Pollaidh & Ben More Assynt Trossachs North

Torridon

Isle Of Man (1:30,000)

England

Cheviot Hills Dartmoor North Dartmoor South Forest Of Bowland Lake District East Lake District North Lake District South East Lake District West Malvern Hills (1:12,500) Peak District Central Peak District North Peak District South Yorkshire Dales Bentham Yorkshire Dales North East Yorkshire Dales North West Yorkshire Dales South East Yorkshire Dales South West

Republic Of Ireland

Connemara (1:30,000) Dingle Peninsula (1:30,000) MacGillycuddy's Reeks (1:30,000) Wicklow Mountains (1:30 000)

Northern Ireland

Mourne Mountains

Brecon Beacons East Brecon Beacons West Cadair Idris Snowdonia Aran Snowdonia North

Snowdonia Rhinogs

TRAIL MAP

1:40,000 - all the mapping you need on one sheet

England Cleveland Way Coast To Coast Cotswold Way Cumbria Way Dales Way Hadrian's Wall Path Nidderdale Way North Downs Way Northumberland Coast Path Peddars Way & Norfolk Coast Path Pennine Bridleway Pennine Way North Pennine Way South Ridgeway Settle To Carlisle Way Shropshire Way South Downs Way South West Coast Path South West Coast Path 2

St Oswald's Way Two Moors Way Thames Path Yorkshire Wolds Way

Scotland

Affric Kintail Way Arran Coastal Way Cape Wrath Trail North Cape Wrath Trail South East Highland Way Great Glen Way John O'Groats Trail Rob Roy Way Skye Trail South Loch Ness Trail Southern Upland Way Speyside Way St Cuthbert's Way The Great Trossachs Path

West Highland Way

Glyndŵr's Way Offa's Dyke Path Wales Coast Path 1 including Anglesey Coastal Path Wales Coast Path 2 Wales Coast Path 3 including Pembrokeshire Coast Path Wales Coast Path 4

ULTRAMAP

1:40,000 - detailed and pocket-sized

Scotland

Arran including Arran Coastal Way Arrochar Alps Ben Alder Ben Lawers & Schiehallion Ben Nevis, Mamores & Grey Corries Cairn Gorm & Ben Avon Crieff & Comrie, Doune, Dunblane Glen Affric

Glen Coe, Glen Etive & Black Mount Loch Earn, Glen Ogle & Killin Loch Lomond & The Trossachs

Loch Monar Ochil Hills

Pentland Hills Suilven, Stac Pollaidh & Lochinver

Trossachs North, Loch Lyon & Crianlarich

England

Dartmoor North Dartmoor South Lake District East Lake District North Lake District South East Lake District West North York Moors East North York Moors West Peak District Central Peak District North Peak District South Yorkshire Dales North East Yorkshire Dales North West

Yorkshire Dales South East

Yorkshire Dales South West

Brecon Beacons East Brecon Beacons West Snowdonia Central Snowdonia North Snowdonia South

BRITISH MOUNTAIN MAP

1:40,000 - detailed mapping of a large area, made in conjunction with the BMC and Mountaineering Scotland

Scotland

Assynt & Coigach Ben Nevis & Glen Coe Cairngorms & Lochnagar Knoydart, Kintail & Glen Affric Schiehallion, Ben Lawers & Glen Lyon Southern Highlands Torridon & Fisherfield

Brecon Beacons

Snowdonia North Snowdonia South

Dark Peak

Dartmoor Lake District North York Moors Yorkshire Dales

MUNROS

CYCLING MAPS

Cycle Touring Clackmannanshire Fast Perthshire

Highland Perthshire Stirling, Forth Valley & The Trossachs

Yorkshire Dales for Cyclists Cycle Rides in the Yorkshire Dales Coast To Coast West for MTB Coast To Coast East for MTB Dales North Yorkshire Dales Cycleway

Off-Road, MTB and Long Distance

British Cycling Map

Dartmoor For Cyclists Forest Of Bowland

CHALLENGE

HARVEY also publishes Fell Race maps for many of the popular UK races.

Scotland Charlie Ramsay Round

Paddy Buckley Round

England Bob Graham Round Frog Graham Round Gerry Charnley Round

S SUMMIT

1:12,500 maps to help with navigation

Scafell

Aonach Mór Beinn Alligin Ben Nevis

Scotland

Buachaille Etive Mòr Creag Meagaidh

© OUTDOOR ATLAS

1:40,000 - detailed mapping of National Parks in a handy book

Loch Lomond & The Trossachs

Lake District Yorkshire Dales

DAY WALKS

Scotland

00

West Lothian Atlas

England - other maps Cannock Chase Settle-Carlisle Railway Wells of Malvern

England - Yorkshire Dales

Askrigg to Aysgarth walks Grassington Walks Hawes Walks Pateley Bridge Walks Reeth Walks Sedbergh Walks Settle Walks Skipton & Surrounding Walks Upper Swaledale Walks Yorkshire Dales For Touring & Planning

MAP GAMES

Map Playing Cards

Lake District Scafell to Windermere Glen Coe Hadrian's Wall Path Peak District Gritstone Edges Pennine Way North Pennine Way South Skye The Cuillin Snowdon

West Highland Way

MAZZLE - Map Jigsaw Puzzle

Ben Nevis & Glen Coe Cairn Gorm Central Lake District Loch Lomond & The Trossachs Mourne Mountains Peak District Skye Cuillin Snowdon

We also stock a range of teaching resources and navigation aids. Please visit our website for full details.

harveymaps.co.uk

MAP "A place to discover how we make maps

Come and see how we make our award winning maps in the Map Bothy. Speak with our knowledgeable and friendly team and browse our range of maps and map gifts in the Map Shop.

Located in **Doune**, Scotland, close to Callander, Dunblane and the city of Stirling.

Just 5 minutes drive from the M9, A9 and A84.

Current opening hours available online.

harveymaps.co.uk

12-22 Main Street, Doune, FK16 6BJ, Scotland T: +44(0) 1786 841202 E: sales@harveymaps.co.uk